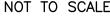
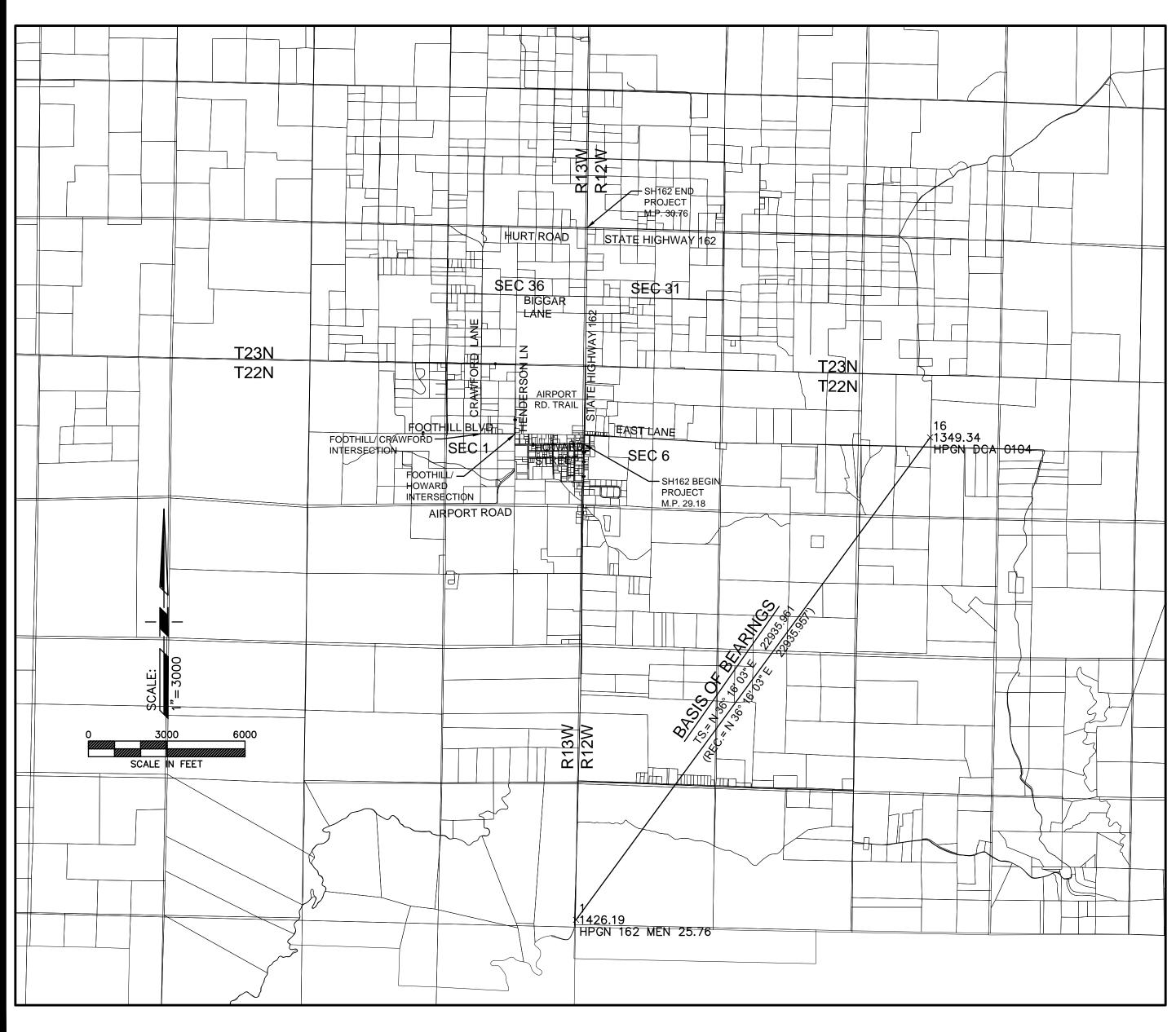
PROJECT LOCATION ふLEGGETT COVELO LAYTONVILLEC BRAGG WILLITS MENDOCINO COMPTCHE UKIAH BOONEVILLE ((28) HOPLANC PT. ARENA

COVELO/ ROUND VALLEY NON-MOTORIZED NEEDS ASSESSMENT AND ENGINEERED FEASIBILITY STUDY

CALIFORNIA DEPARTMENT OF TRANSPORTATION AND MENDOCINO COUNCIL OF GOVERNMENTS

MENDOCINO COUNTY MAP NOT TO SCALE





PREPARED FOR

PREPARED BY



OCTOBER 2013

SHEET INDEX

SHEET #	DRAWING	DESCRIPTION	MENDOC COUNTY
GENERAL			
1	1	COVER SHEET	
2	2	CONTROL MAP	
TRAIL PLANS - H	HIGHWAY 162		
1	3	TRAIL ALIGNMENT TOPO MAP	
2	4	TRAIL ALIGNMENT TOPO MAP	
3	5	TRAIL ALIGNMENT TOPO MAP	
4	6	TRAIL ALIGNMENT TOPO MAP	
5	7	TRAIL ALIGNMENT TOPO MAP	
6	8	TRAIL ALIGNMENT TOPO MAP	
7	9	TRAIL ALIGNMENT TOPO MAP	
TRAIL PLANS - I	NTERSECTION AT FOOTH	HLL BLVD & HOWARD ST	
8	10	TRAIL ALIGNMENT TOPO MAP	
<u>TRAIL PLANS - E</u>	EAST/ WEST		
9	11	TRAIL ALIGNMENT TOPO MAP	
TRAIL PLANS - I	NTERSECTION AT FOOTH	HILL BLVD & CRAWFORD LANE	
10	12	TRAIL ALIGNMENT TOPO MAP	

HORIZONTAL BASIS AND VERTICAL DATUM:

BEARINGS AND DISTANCES ARE IN GRID.

HORIZONTAL DATUM-BETWEEN FOUND HPGN POINTS DESIGNATED AS 162 MEN 25.76 AND HPGN D CA 01 04. USE COMBINED SCALE FACTOR 0.99992445 WITH EPOCH DATE 2010.00. USE RECIPROCAL 1.0000755557 TO ACHIEVE GROUND DISTANCES.

VERTICAL DATUM-NAVD 1988, BASED ON NGS BENCH MARK DESIGNATED AS R 633 RESET 1956 ELEVATION= 1417.5.

RECORD DISTANCE BETWEEN HPGN 162 MEN 25.76 AND HPGN D CA 01 04= N36°16'03"E, 22,935.957 FEET - T.S. 22,935.961 FEET.

VERTICAL DATUM: R 633 RESET 1956 ELEV. =1417.5 ' - CONTROL POINT #92 0.5 MILE WEST ALONG HOWARD STREET FROM THE POST OFFICE AT COVELO, THENCE 0.6 MILE SOUTHWEST ALONG AIRPORT ROAD, AT THE COVELO AIRPORT, ABOUT 0.4 MILE WEST OF THE HANGAR, 8.2 FEET WEST OF THE WINDSOCK, 2.0 FEET EAST OF A WITNESS POST, AND SET IN THE TOP OF A CONCRETE POST PROJECTING 0.5 FEET ABOUT THE GROUND.

ALTERNATE VERTICAL DATUM: 19 S USGS; DO NOT USE PUBLISHED DATUM OF 1404.6 - THIS PROJECT ELEVATION = 1400.85' AT THE BANK OF COVELO, IN THE EAST WALL, 1 FOOT SOUTH OF THE NORTHEAST CORNER OF THE BUILDING, AND 4.2 FEET ABOVE THE SIDEWALK. A UNITED STATES GEOLOGICAL SURVEY STANDARD DISK, STAMPED 19 S 1924 AND SET VERTICALLY.

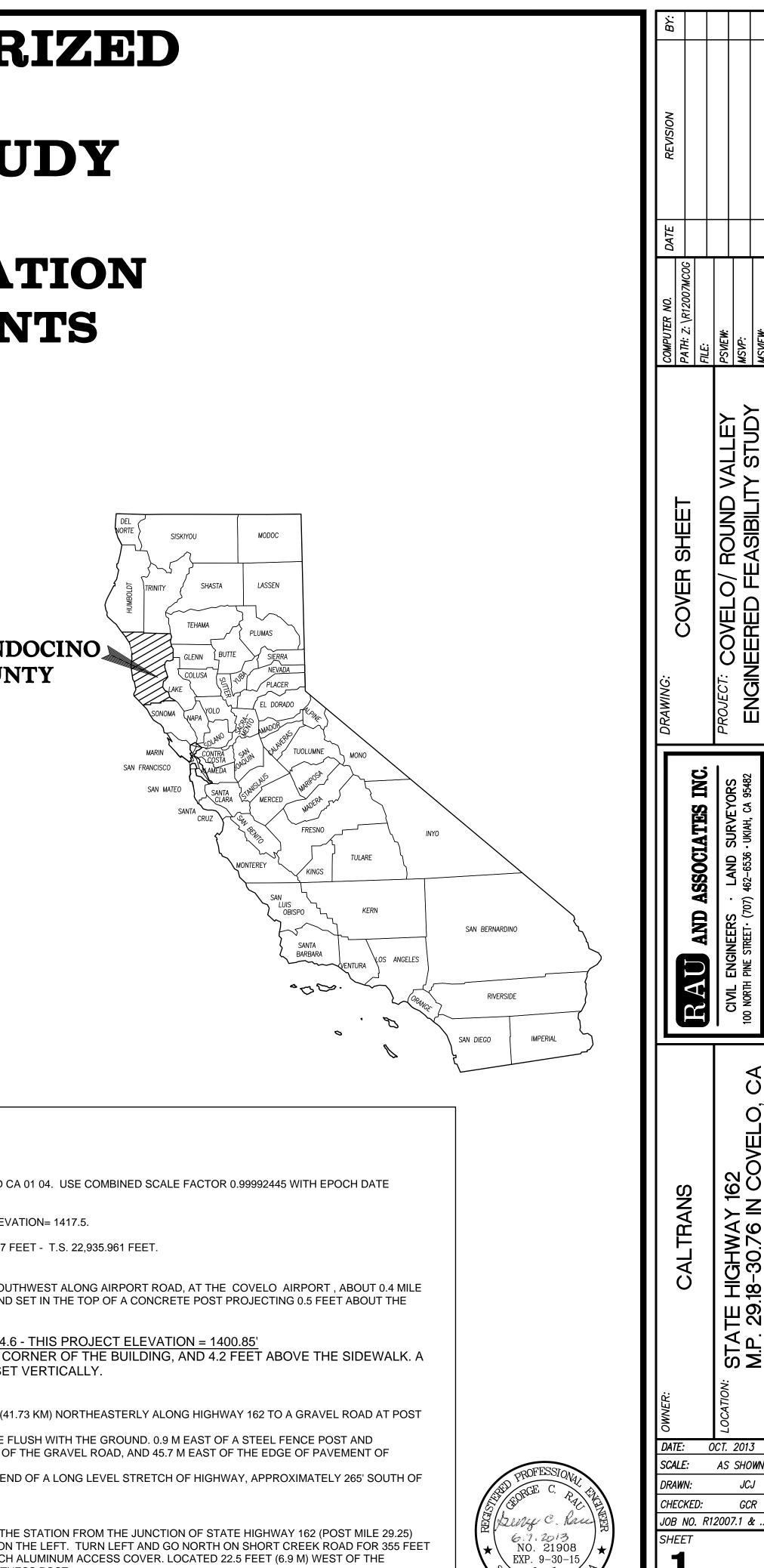
LOCATION OF 162 MEN 25.76 - CONTROL POINT #1

TO REACH THE STATION FROM THE INTERSECTION OF HIGHWAYS 101 AND 162 PROCEED 25.76 MI (41.73 KM) NORTHEASTERLY ALONG HIGHWAY 162 TO A GRAVEL ROAD AT POST MILE 25.76 AND THE STATION ON THE EAST SIDE OF HWY 162 THAT HEADS SOUTHERLY. THE STATION IS A SURVEY DISK ENCASED WITH PVC PIPE WITH ACCESS COVER SET IN CONCRETE FLUSH WITH THE GROUND. 0.9 M EAST OF A STEEL FENCE POST AND CARSONITE MARKER, 16.3 M EAST OF THE CENTERLINE OF HIGHWAY 162 AT THE EASTERLY EDGE OF THE GRAVEL ROAD, AND 45.7 M EAST OF THE EDGE OF PAVEMENT OF HIGHWAY 162.

THE STATION IS LOCATED NEAR THE NORTH END OF A LONG DOWNGRADE (HILL) AND THE SOUTHEND OF A LONG LEVEL STRETCH OF HIGHWAY, APPROXIMATELY 265' SOUTH OF THE 'WELCOME TO ROUND VALLEY' SIGN.

LOCATION OF HPGN- D CA 01 04 - CONTROL POINT #16

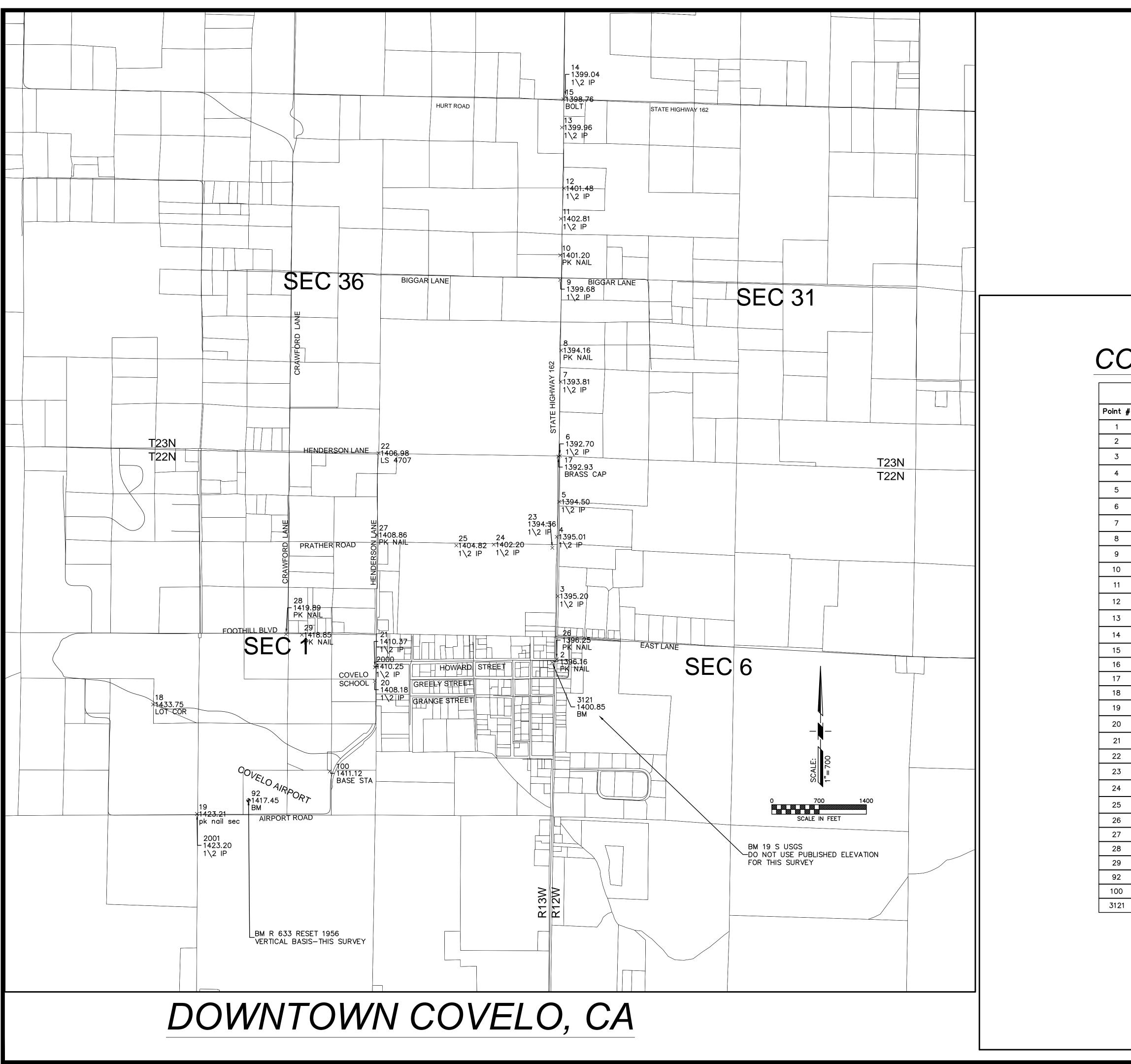
THE STATION IS LOCATED IN ROUND VALLEY ABOUT 2.5 MI (4.0 KM) EAST OF COVELO. TO REACH THE STATION FROM THE JUNCTION OF STATE HIGHWAY 162 (POST MILE 29.25) AND EAST LANE IN COVELO, GO EAST ON EAST LANE FOR 2.5 MI (4.0 KM) TO SHORT CREEK ROAD ON THE LEFT. TURN LEFT AND GO NORTH ON SHORT CREEK ROAD FOR 355 FEET (108.2 M) TO THE STATION ON THE LEFT. THE STATION IS A 2.5 INCH ALUMINUM DISK INSIDE A 6 INCH ALUMINUM ACCESS COVER. LOCATED 22.5 FEET (6.9 M) WEST OF THE CENTERLINE OF SHORT CREEK ROAD AND 2 FT (0.6 M) EAST OF THE FENCE AND A FIBERGLASS WITNESS POST.



CIVIL

of

SHEET

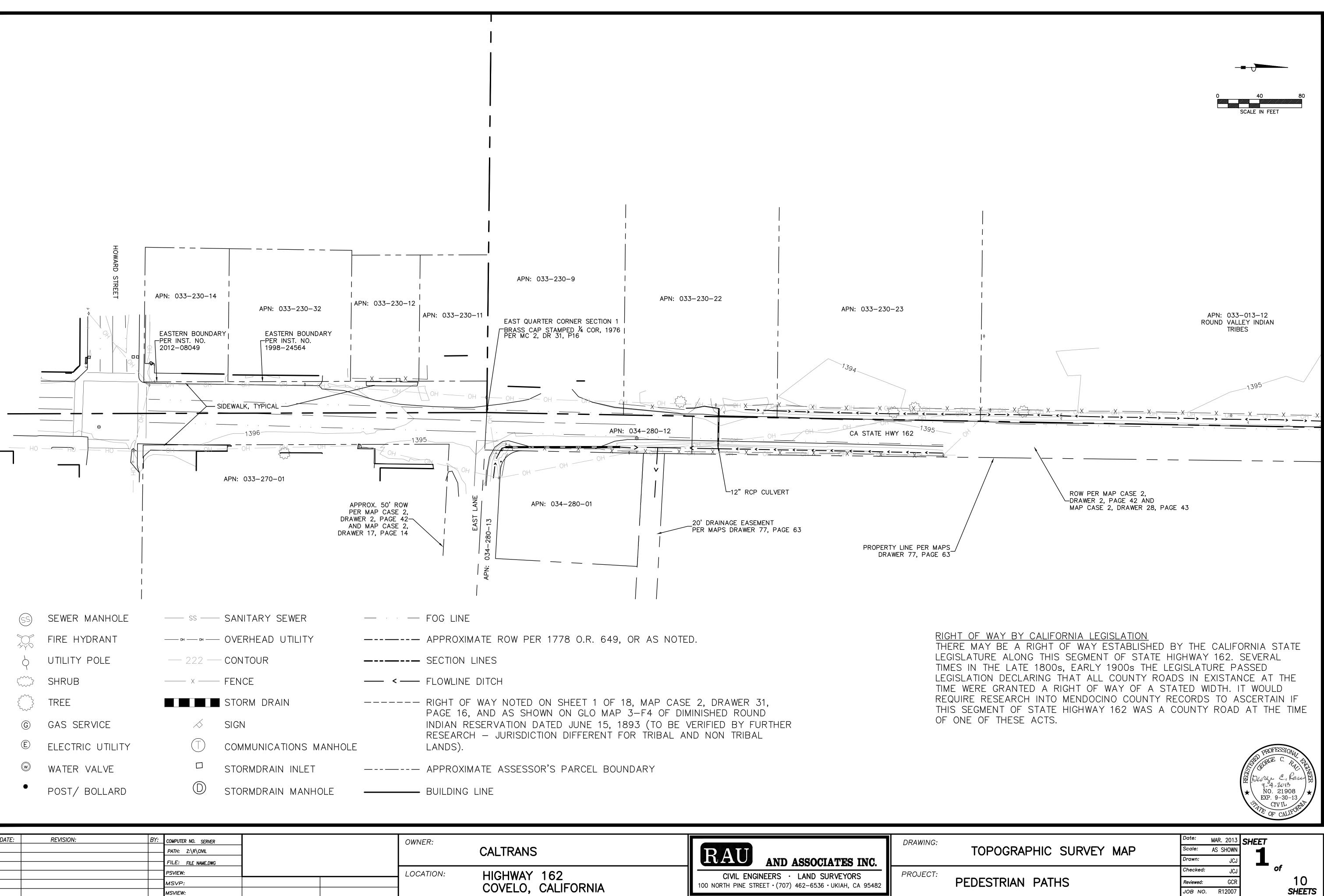


CONTROL SCHEDULE

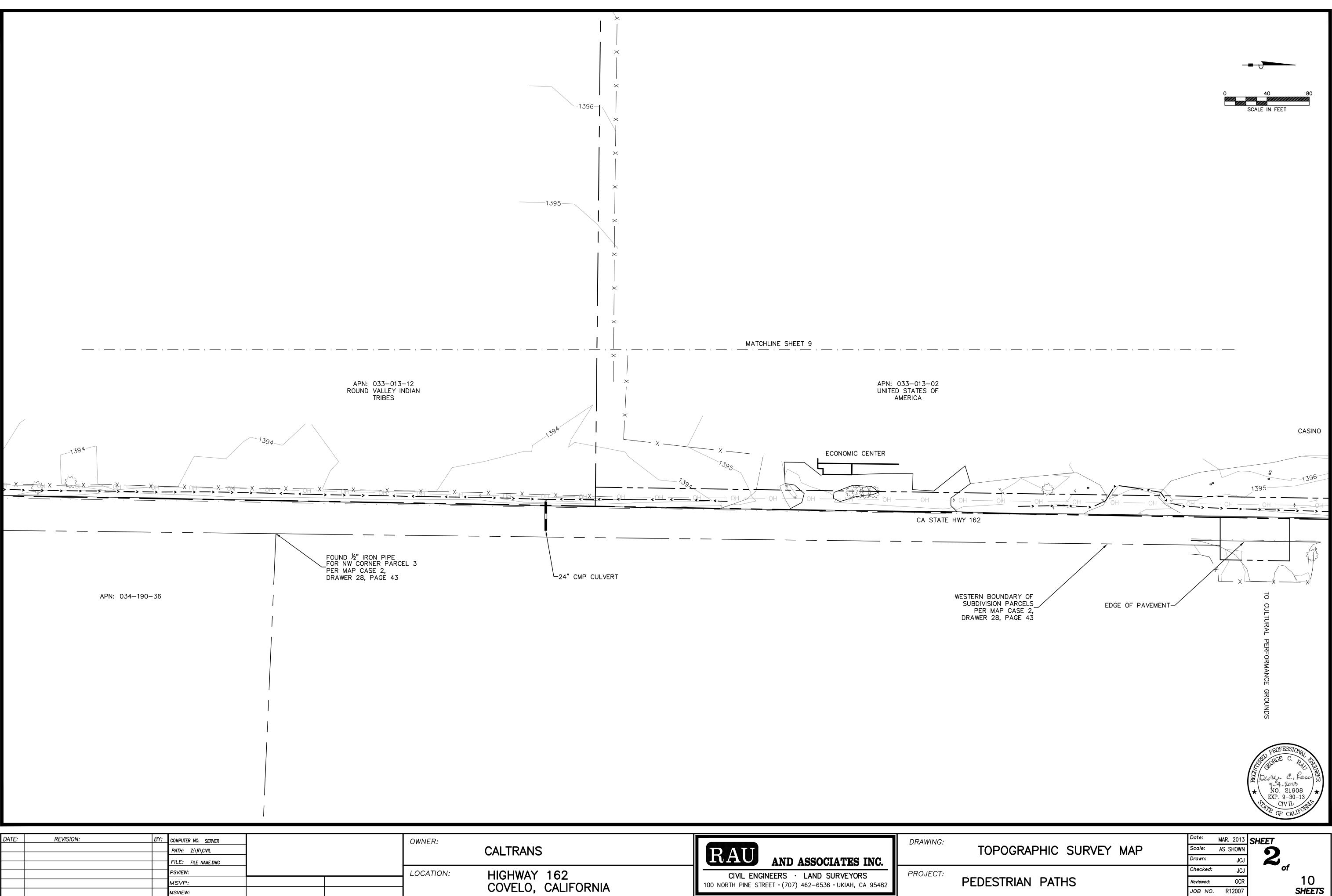
		Point ⁻	Table	
#	Northing	Easting	Description	Elevation
	2399448.17	6210647.43	HPGN 162 MEN 25.76	1426.19
	2417698.55	6210973.17	PK NAIL	1396.16
	2418634.87	6210988.57	1\2 IP	1395.20
	2419512.47	6210972.58	1\2 IP	1395.01
	2420031.06	6211011.35	1\2 IP	1394.50
	2420713.23	6211020.17	1\2 IP	1392.70
	2421808.06	6211032.24	1\2 IP	1393.81
	2422273.56	6211038.20	PK NAIL	1394.16
	2423315.22	6211023.48	1\2 IP	1399.68
	2423680.79	6211024.44	PK NAIL	1401.20
	2424222.11	6211034.62	1\2 IP	1402.81
	2424671.59	6211079.08	1\2 IP	1401.48
	2425572.58	6211049.24	1\2 IP	1399.96
	2426024.10	6211100.93	1\2 IP	1399.04
	2425990.68	6211070.63	BOLT	1398.76
	2417940.60	6224215.34	HPGN DCA 0104	1349.34
	2420702.45	6210996.95	BRASS CAP	1392.93
	2417031.19	6204997.44	LOT COR	1433.75
	2415410.19	6205646.82	pk nail sec	1423.21
	2417377.22	6208279.37	1\2 IP	1408.18
	2417581.63	6208281.53	1\2 IP	1410.37
	2420751.87	6208335.02	LS 4707	1406.98
	2419349.28	6210907.03	1\2 IP	1394.36
	2419397.94	6210040.12	1\2 IP	1402.20
	2419385.13	6209486.02	1\2 IP	1404.82
	2417698.54	6210973.17	PK NAIL	1396.25
	2419540.53	6208309.39	PK NAIL	1408.86
	2418070.91	6206965.00	PK NAIL	1419.89
	2418062.04	6207199.99	PK NAIL	1418.85
	2415611.02	6206410.36	ВМ	1417.45
)	2416040.29	6207612.63	BASE STA	1411.12
1	2417651.59	6210904.10	ВМ	1400.85

BY:					
REVISION					
DATE					
COMPUTER NO.	PATH: Z: \R12007MCOG	FILE:	PSVIEW	:dasm	MSVIEW:
DRAWING:	CONTROL MAP				
		LATA AND ASSOCIATES INC.		CIVIL ENGINEERS · LAND SURVEYORS 100 NORTH PINE STREET· (707) 462-6536 · UKIAH. CA 95482	
DWNER:	CALTRANS		OCATION: OT A TE I IIOI IIIO 1000	STATE HIGHWAY 102	M.P. 29.18-30.76 IN COVELO, CA
DAT	TE: LE:	(201. SHC	

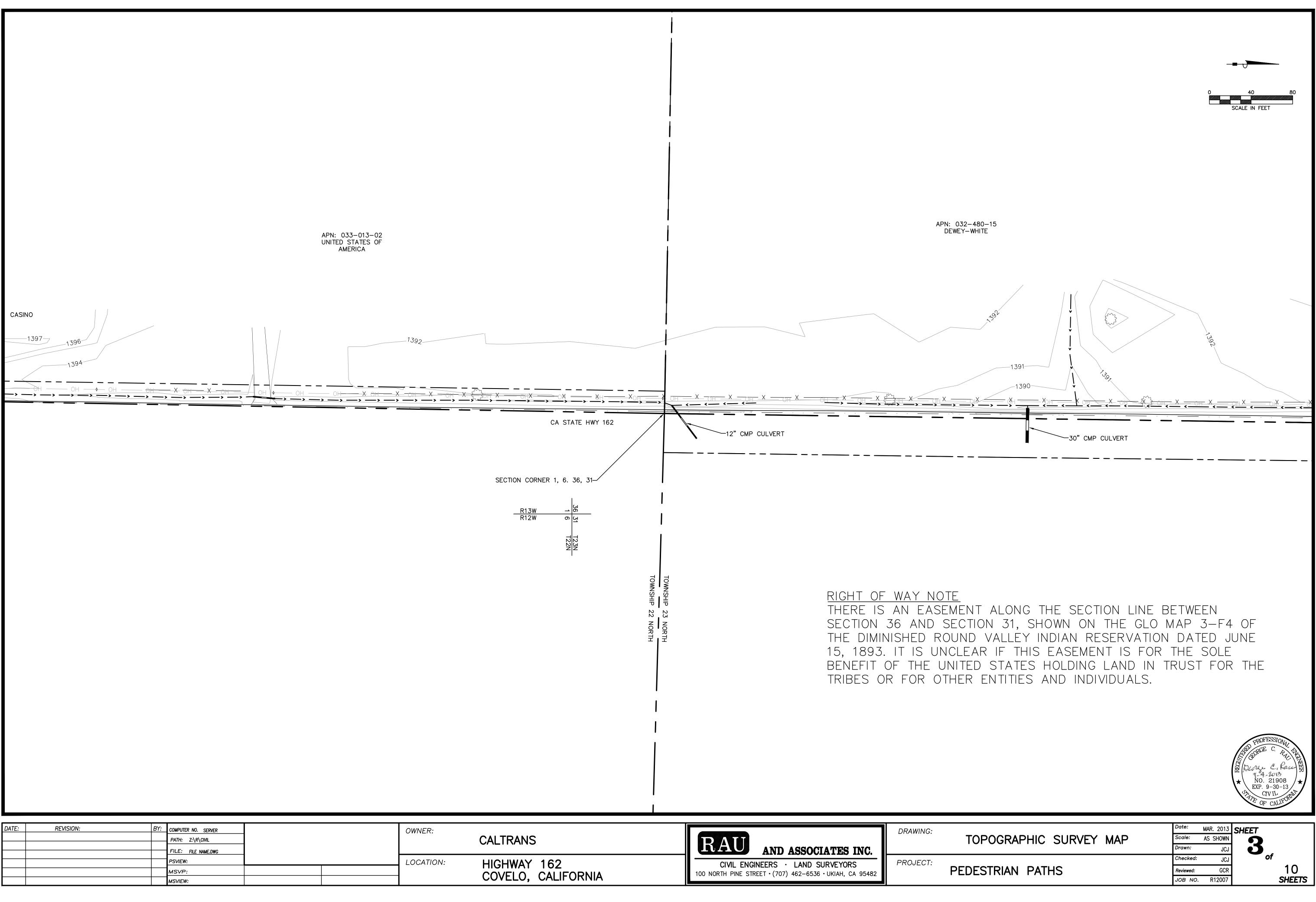




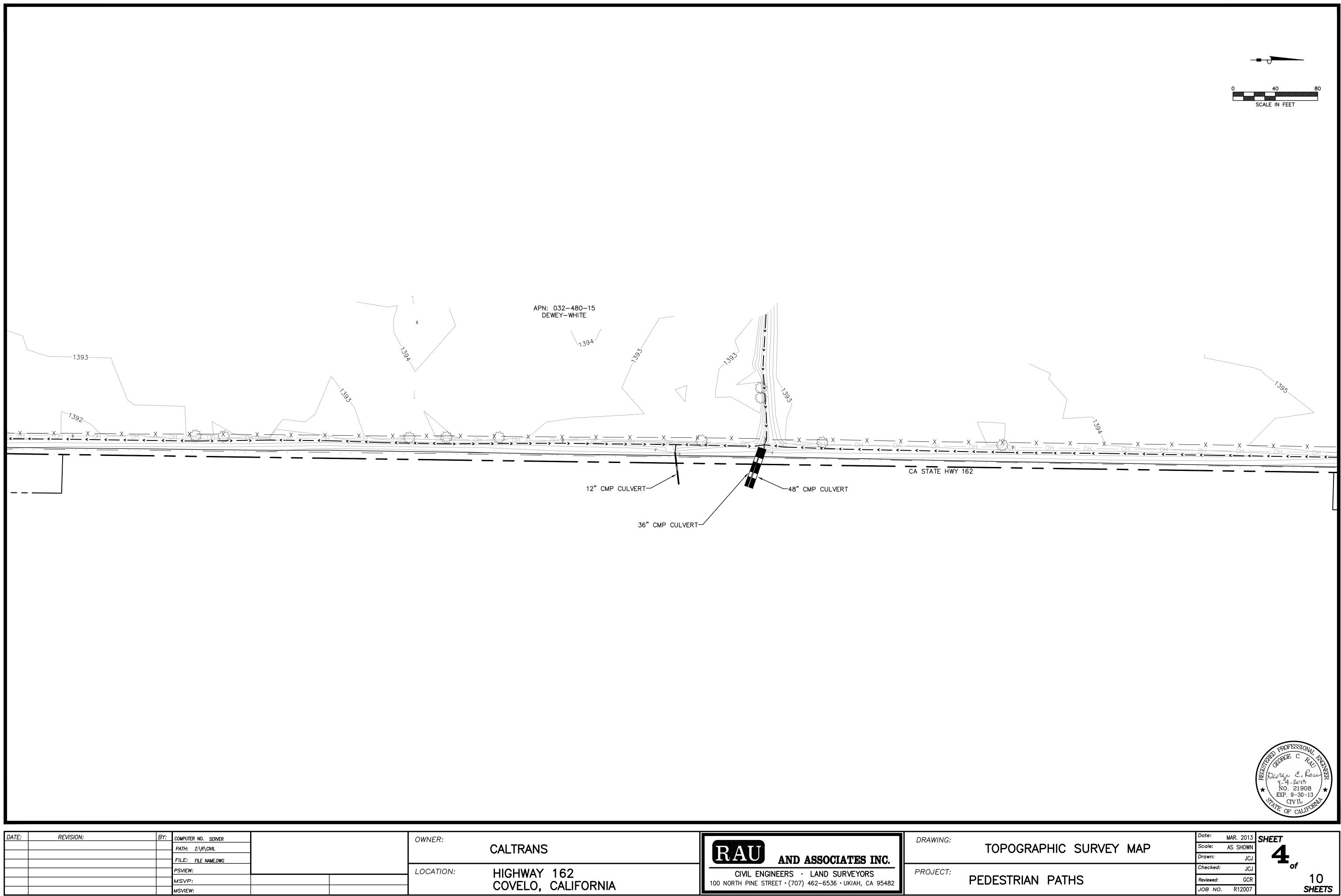
DATE:	COMPUTER NO. SERVER PATH: Z:\R\CIVIL FILE: FILE NAME.DWG	OWNER:	CALTRANS	RAU AND ASSOCIATES INC.	DRAWING:
	PSVIEW:	LOCATION:	HIGHWAY 162		PROJECT:
	MSVP:			100 NORTH PINE STREET • (707) 462–6536 • UKIAH, CA 95482	F
	MSVIEW:		COVELO, CALIFORNIA		



DATE:	REVISION: B	Y: COMPUTER NO. SERVER PATH: Z:\R\CIVIL FILE: FILE NAME.DWG	-	OWNER: CALTRANS		RAU AND ASSOCIATES INC.	DRAWING:
		PSVIEW: MSVP: MSVIEW:		LOCATION:	HIGHWAY 162 COVELO, CALIFORNIA	CIVIL ENGINEERS · LAND SURVEYORS 100 NORTH PINE STREET · (707) 462-6536 · UKIAH, CA 95482	PROJECT:

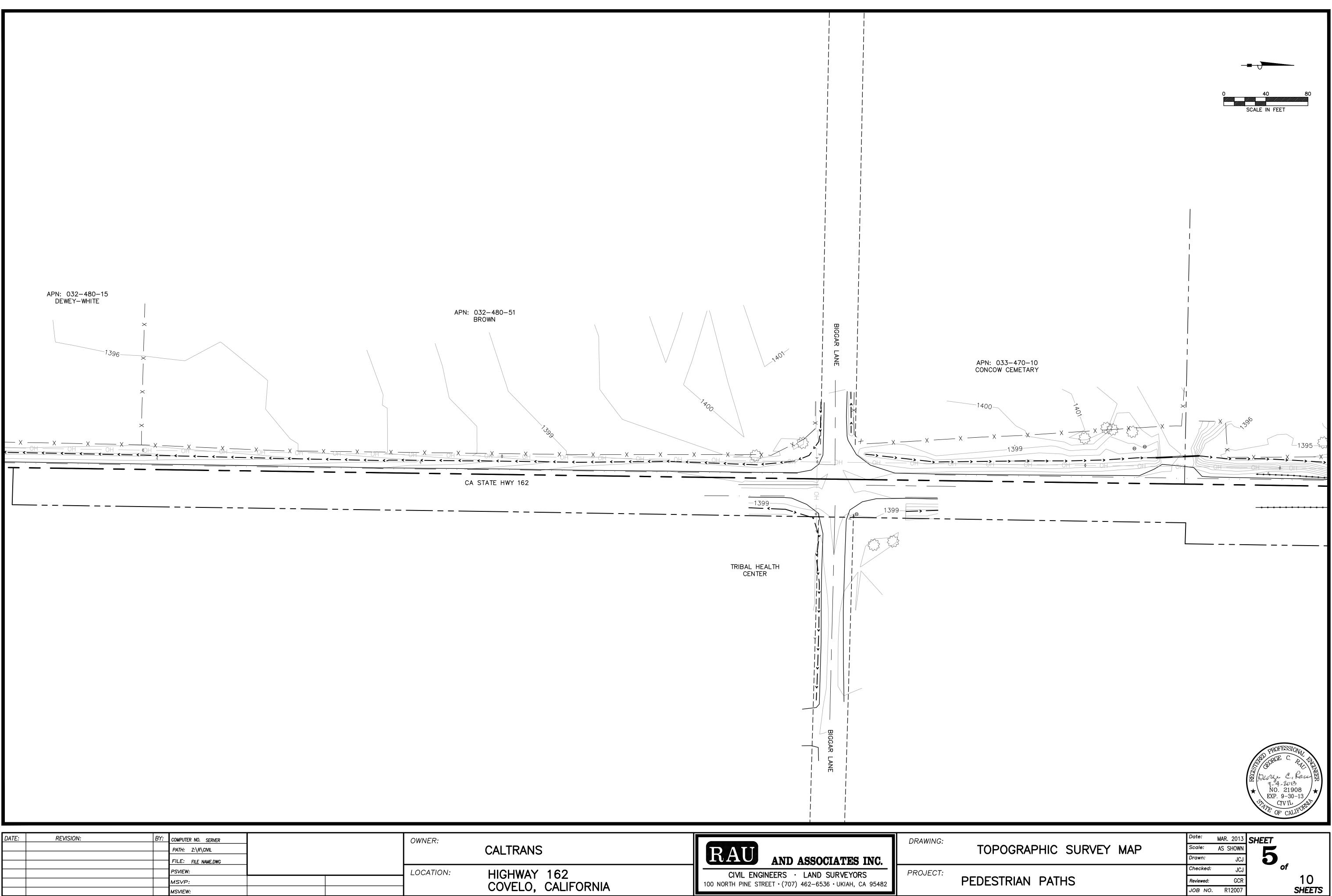


REVISION.	Ы.	COMPUTER NO. SERVER		(
		PATH: Z:\R\CIVIL		
		FILE: FILE NAME.DWG		
		PSVIEW:		
		MSVP:		
		MSVIEW:		

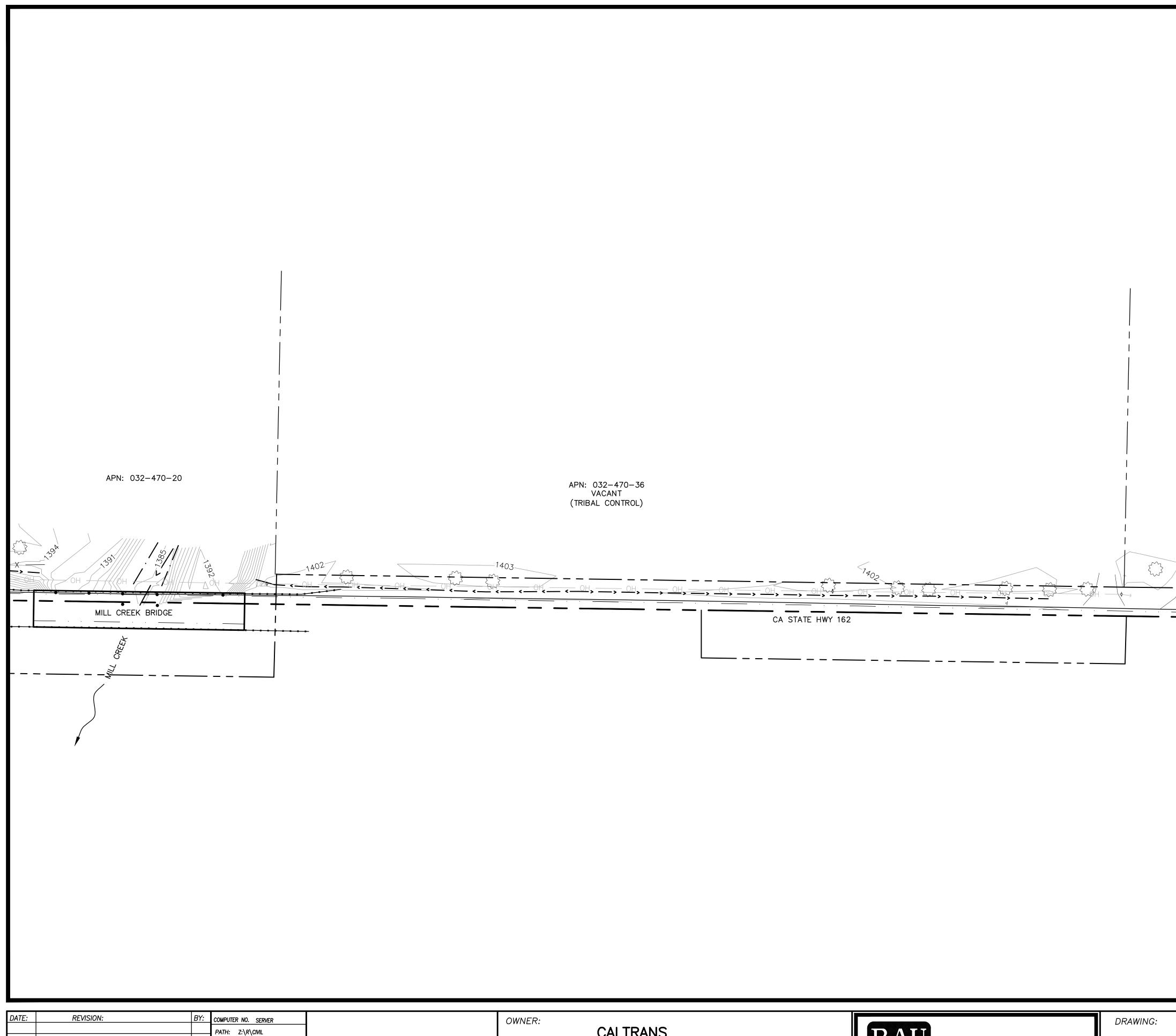


	FILE: FILE NAME.DWG	
	PSVIEW:	
		1
	MSVP:	
	MSVIEW:	

CALTRANS	RAU AND ASSOCIATES INC.	DRAWING:
TION: HIGHWAY 162 COVELO, CALIFORNIA	CIVIL ENGINEERS · LAND SURVEYORS 100 NORTH PINE STREET · (707) 462-6536 · UKIAH, CA 95482	PROJECT:




	CALTRANS	RAU AND ASSOCIATES INC.
LOCATION:	HIGHWAY 162 COVELO, CALIFORNIA	CIVIL ENGINEERS · LAND SURVEYORS 100 NORTH PINE STREET · (707) 462-6536 · UKIAH, CA 95482



	FILE: FILE NAME.DWG	
	PSVIEW:	
	MSVP:	
	MSVIEW:	

	0 40 80 SCALE IN FEET SCALE IN FEET
APN: 032-470-36 VACANT (TRIBAL CONTROL)	APN: 032-470-35 VACANT (TRIBAL CONTROL)
	★ NO. 21908 EXP. 9-30-13 W. OF CALIFORN

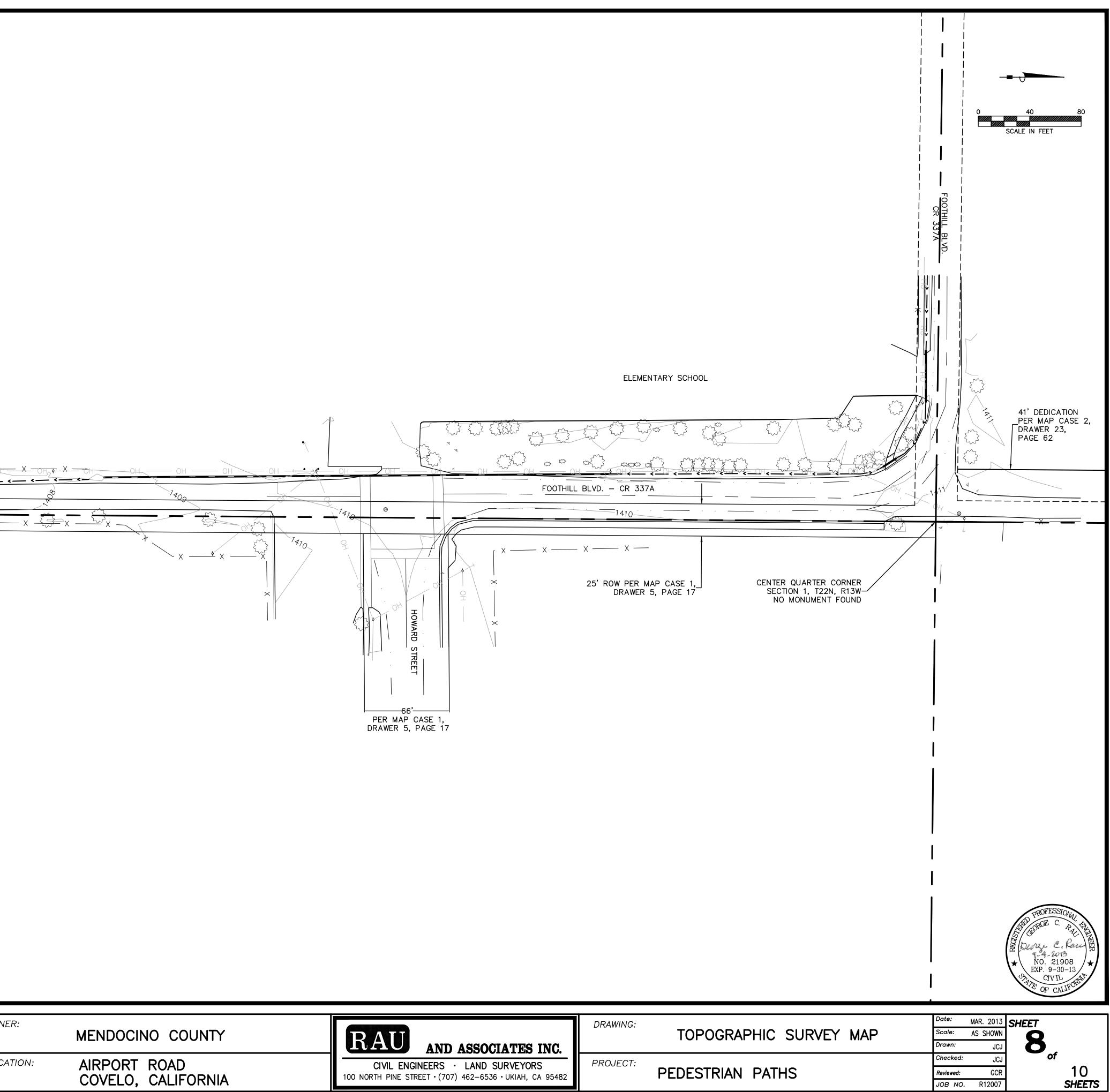



MSVIEW:

ER: CALTRANS		APN: 032-470-07 UNITED METHODIST CHURCH	HAR ROAD	↓ ↓
ATION: HIGHWAY 162 COVELO, CALIFORNIA LOUID NORTH PINE STREET · (707) 462-6536 · UKIAH, CA 95482 100 NORTH PINE STREET · (707) 462-6536 · UKIAH, CA 95482 100 NORTH PINE STREET · (707) 462-6536 · UKIAH, CA 95482	CALTRANS	RAU AND ASSOCIATES INC. CIVIL ENGINEERS · LAND SURVEYORS	TOPOGRAPHIC SURVEY MAP PROJECT:	Date: MAR. 2013 Scale: AS SHOWN Drawn: JCJ Checked: JCJ

X	— X —	_ X	— X ——	— X —				— XH	— Xon —	X
 X					AIRPOF	<u>RT ROAD –</u>	CR 337B			
 					AIRPOF	<u>RT ROAD –</u>	CR 337B			Z X
					AIRPOF	<u>RT ROAD –</u>	CR 337B			

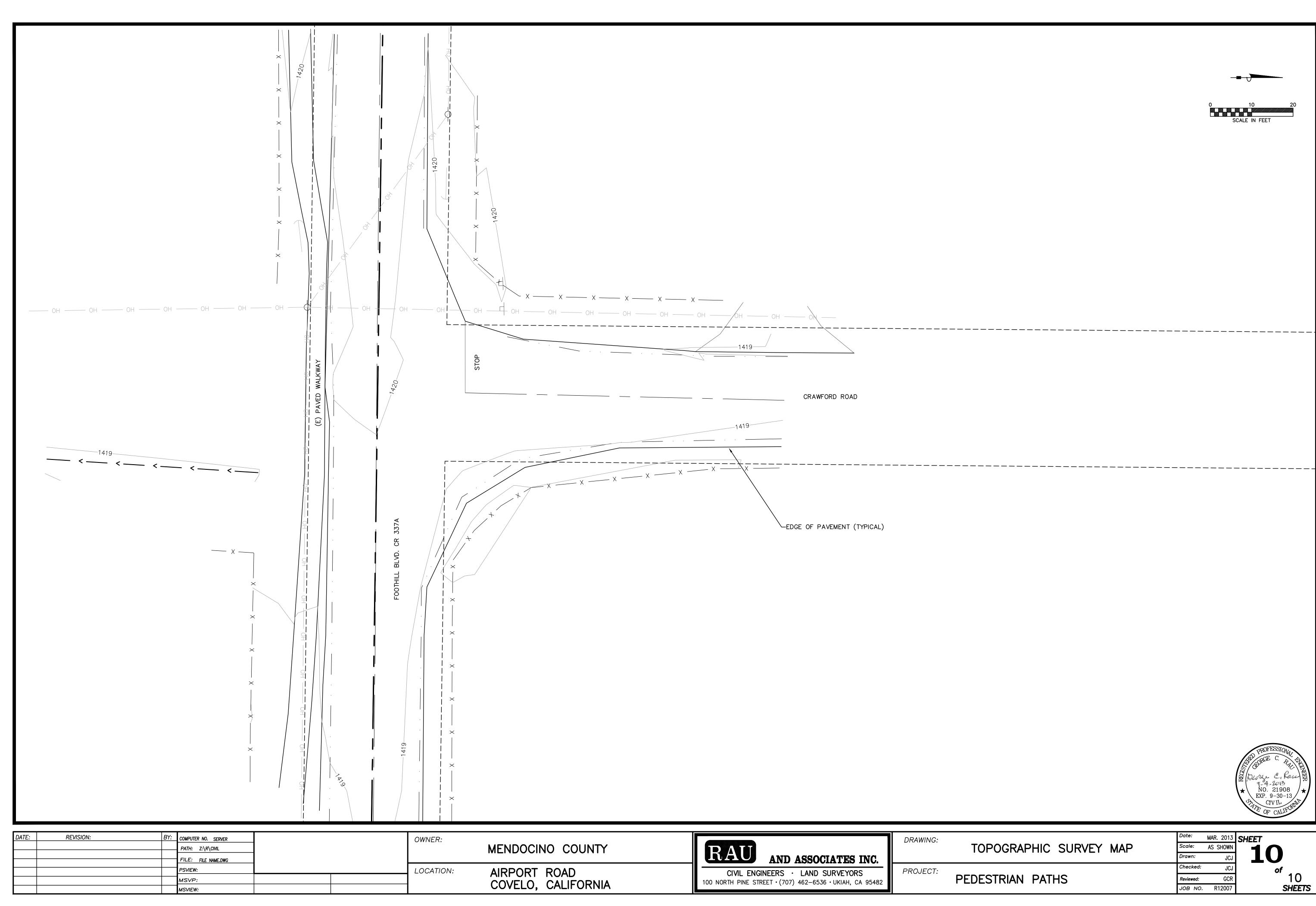
DATE:	REVISION: BY:	COMPUTER NO. SERVER PATH: Z:\R\CIVIL FILE: FILE NAME.DWG	OWNER: MENDOCINO COUNTY		RAU AND ASSOCIATES INC.	DRAWING:
		PSVIEW:	LOCATION:	AIRPORT ROAD	CIVIL ENGINEERS · LAND SURVEYORS	PROJECT:
		MSVP:		COVELO, CALIFORNIA	100 NORTH PINE STREET \cdot (707) 462–6536 \cdot UKIAH, CA 95482	
		MSVIEW:				

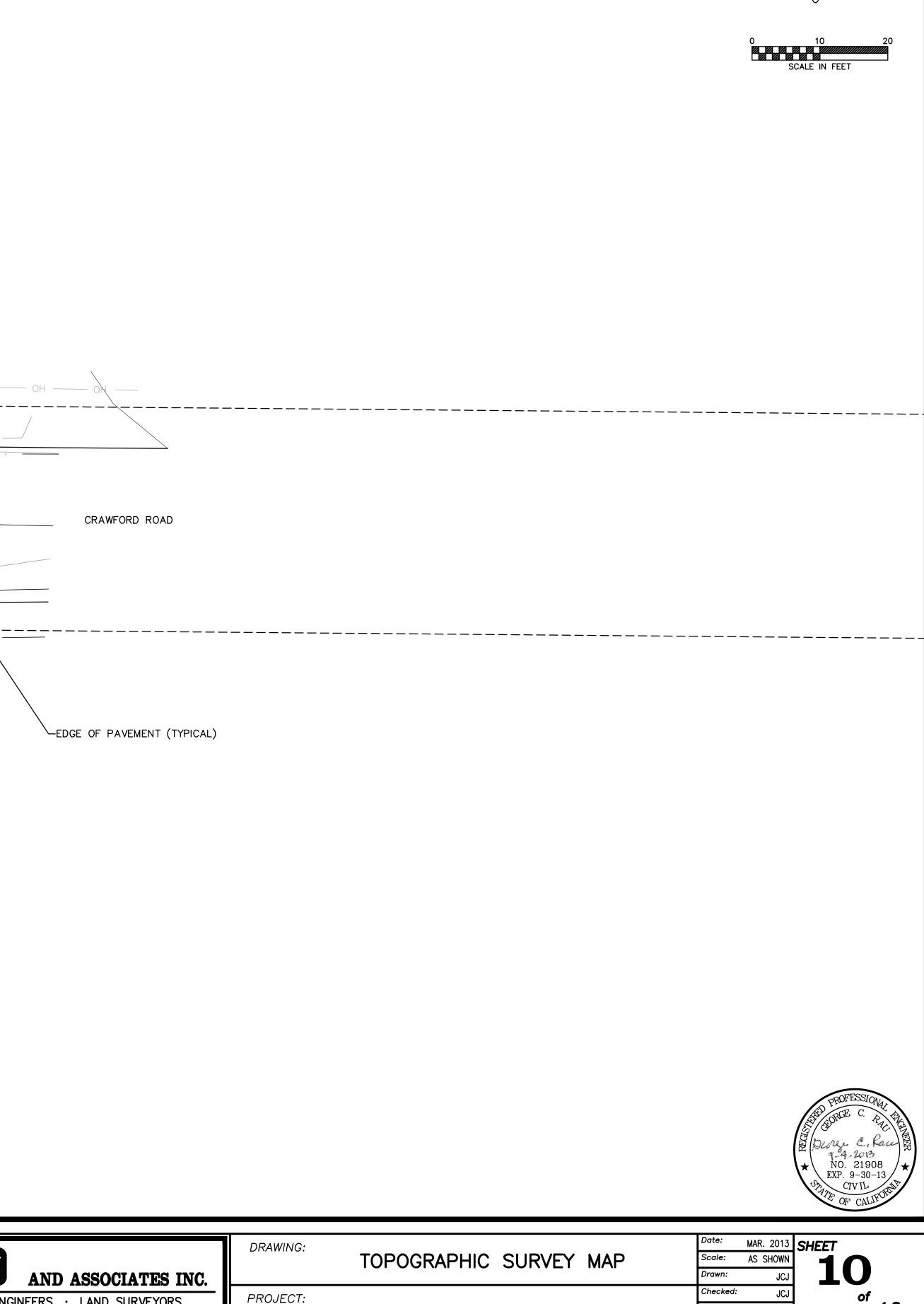




DATE:	REVISION:	<u>BI:</u>	COMPUTER NO. SERVER	
			. PATH: Z:\R\CIVIL	
			FILE: FILE NAME.DWG	
			PSVIEW:	
			MSVP:	
			MSVIEW:	

R: V	ARIOUS	RAU	AND ASSOCIATES INC.	DRAWING:
•	FIELD COVELO, CALIFORNIA		INEERS · LAND SURVEYORS REET · (707) 462-6536 · UKIAH, CA 95482	PROJECT:





Checked: PEDESTRIAN PATHS Reviewed: JOB NO. R12007

"10 *SHEETS*

GCR