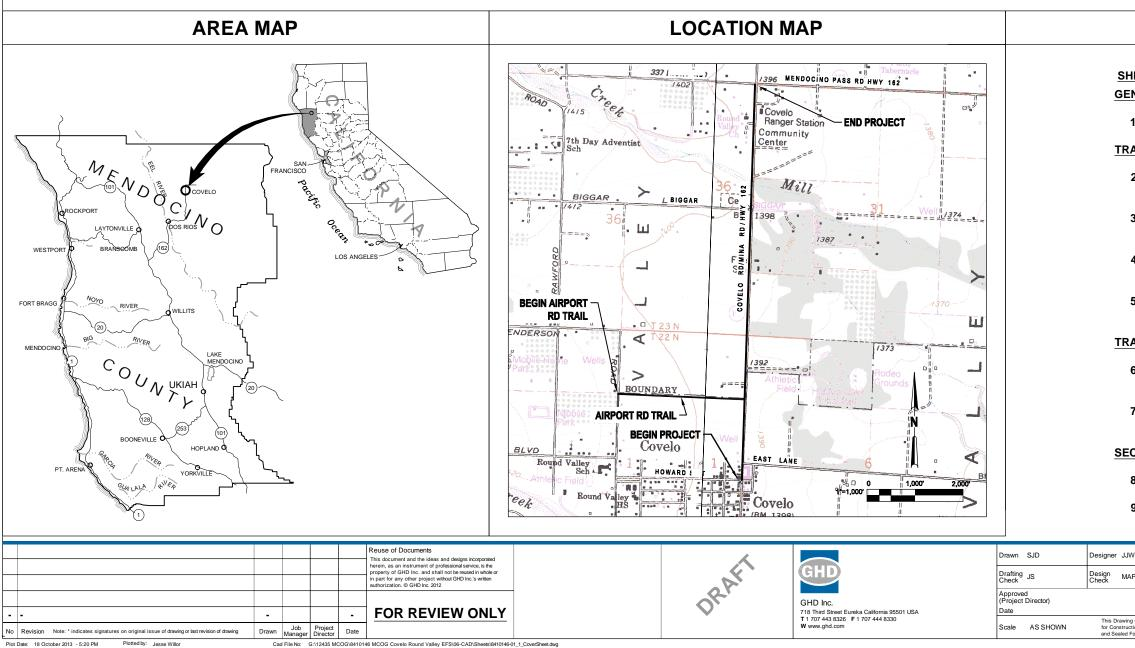
MENDOCINO COUNCIL OF GOVERNMENTS & CALTRANS COVELO / ROUND VALLEY NON-MOTORIZED NEEDS ASSESSMENT & EFS

CONCEPTUAL STATE ROUTE 162 CLASS I TRAIL IMPROVEMENT PLANS OCTOBER 2013

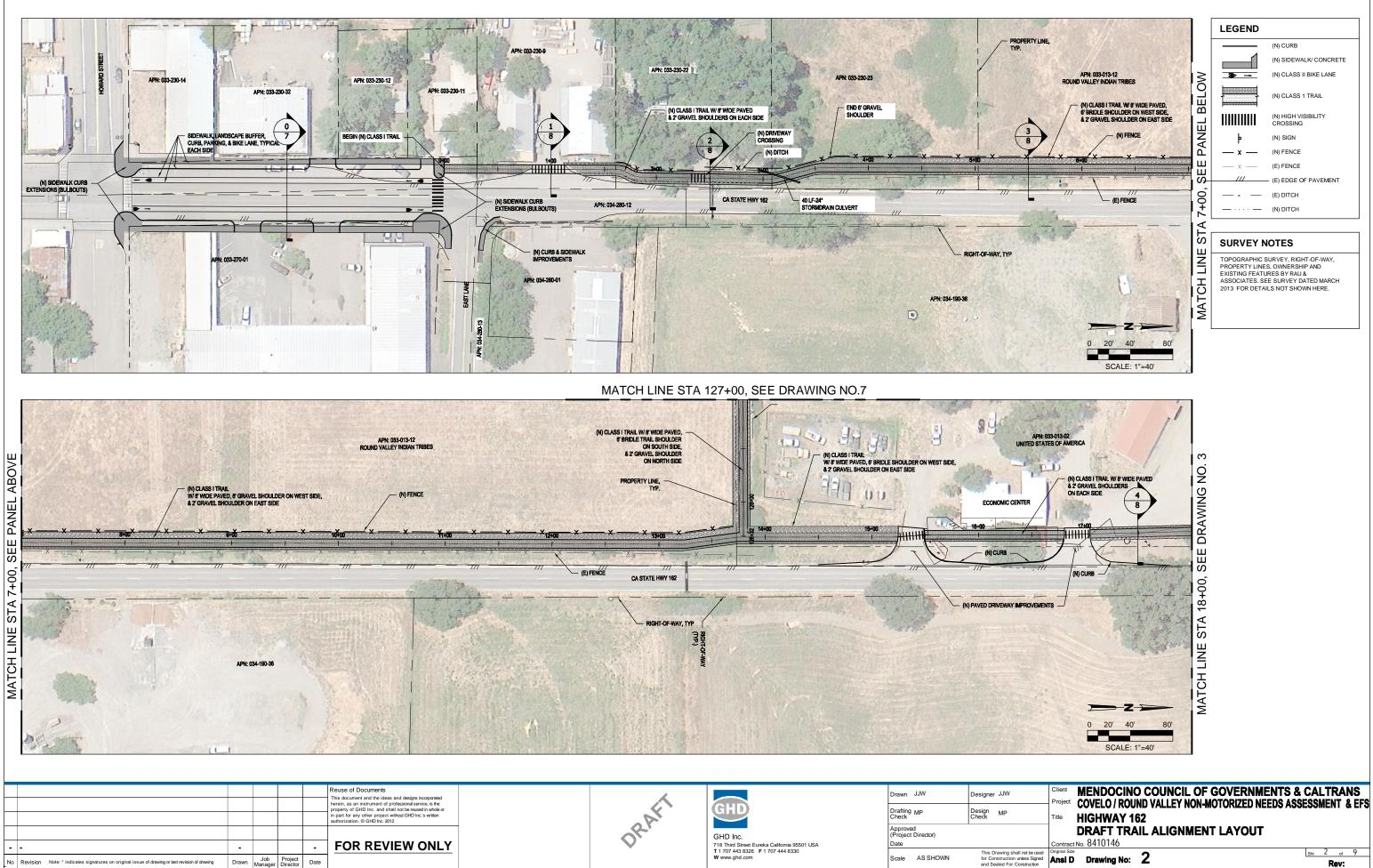




SHEET INDEX

HEET NO. INERAL	DRAWING	DESCRIPTION
1	1	COVER SHEET
AIL PLAN	<u>S - HIGHWAY 162</u>	
2	2 [DRAFT TRAIL ALIGNMENT LAYOUT HOWARD STREET TO STA 18+00
3	3 C	DRAFT TRAIL ALIGNMENT LAYOUT STA 18+00 TO STA 39+00
4	4 C	RAFT TRAIL ALIGNMENT LAYOUT STA 39+00 TO STA 61+00
5	5 C	DRAFT TRAIL ALIGNMENT LAYOUT STA 61+00 TO HURT ROAD
AIL PLAN	S - EAST-WEST TRA	<u>IIL</u>
6		DRAFT TRAIL ALIGNMENT LAYOUT HENDERSON LANE TO STA 21+50
7	7 [RAFT TRAIL ALIGNMENT LAYOUT STA 21+50 TO HIGHWAY 162
CTIONS		
8	8	TYPICAL CROSS SECTIONS
9	9	TYPICAL CROSS SECTIONS
I,		
		COUNCIL OF GOVERNMENTS & CALTRANS VALLEY NON-MOTORIZED NEEDS ASSESSMENT & EFS T

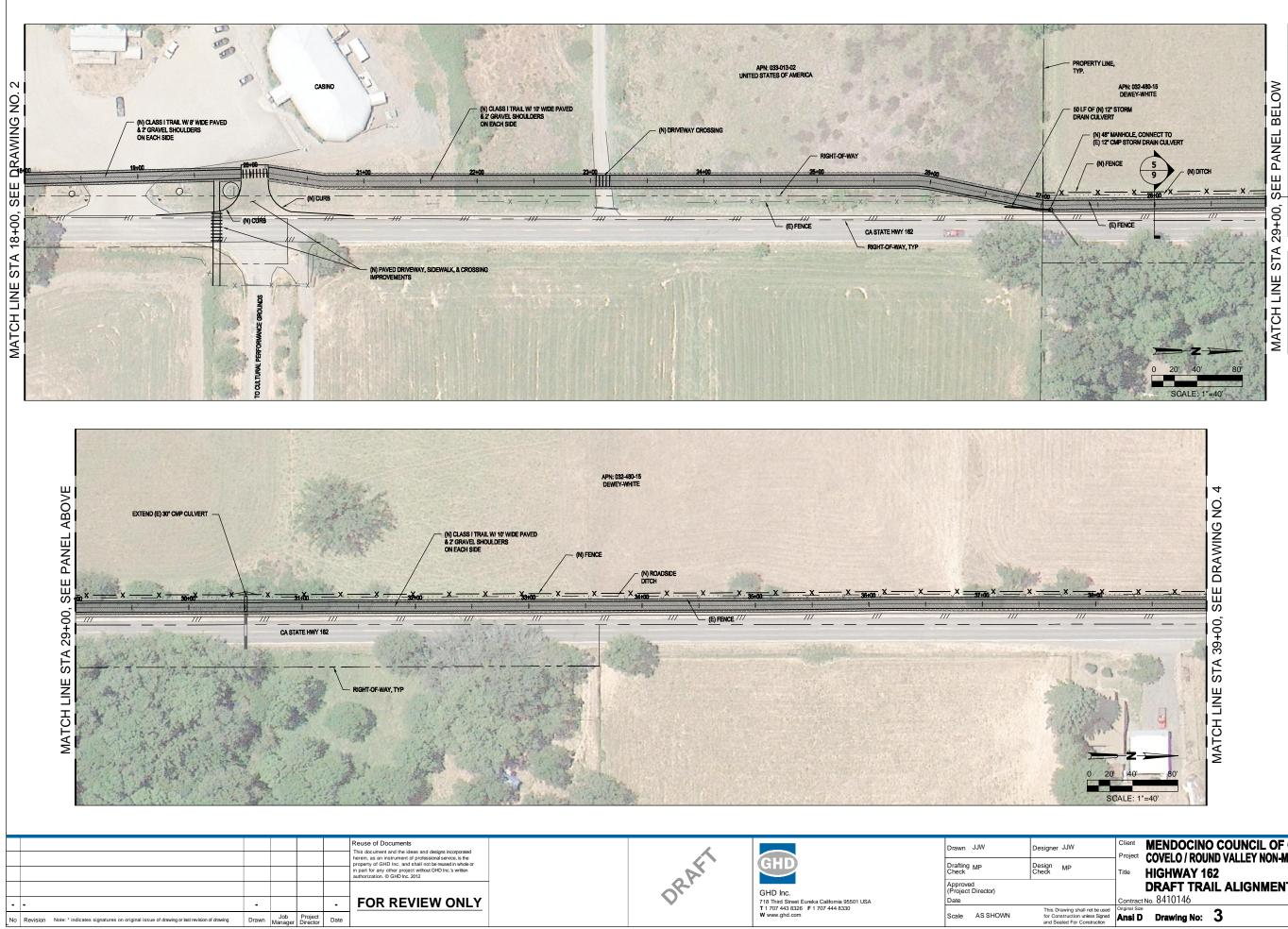
	Contract No. 8410146				
y shan not be used		Sht	1	of	9
tion unless Signed For Construction	Ansi D Drawing No: 7		Re	ev:	



Plot Date: 18 October 2013 - 5:13 PM Plotted by: Jesse Wil	Willor
--	--------

Cad File No: G:\12435 MCOG\8410146 MCOG Covelo Round Valley EFS\06-CAD\Sheets\8410146-TRAIL-LAYOUT.dwg

Ζ			



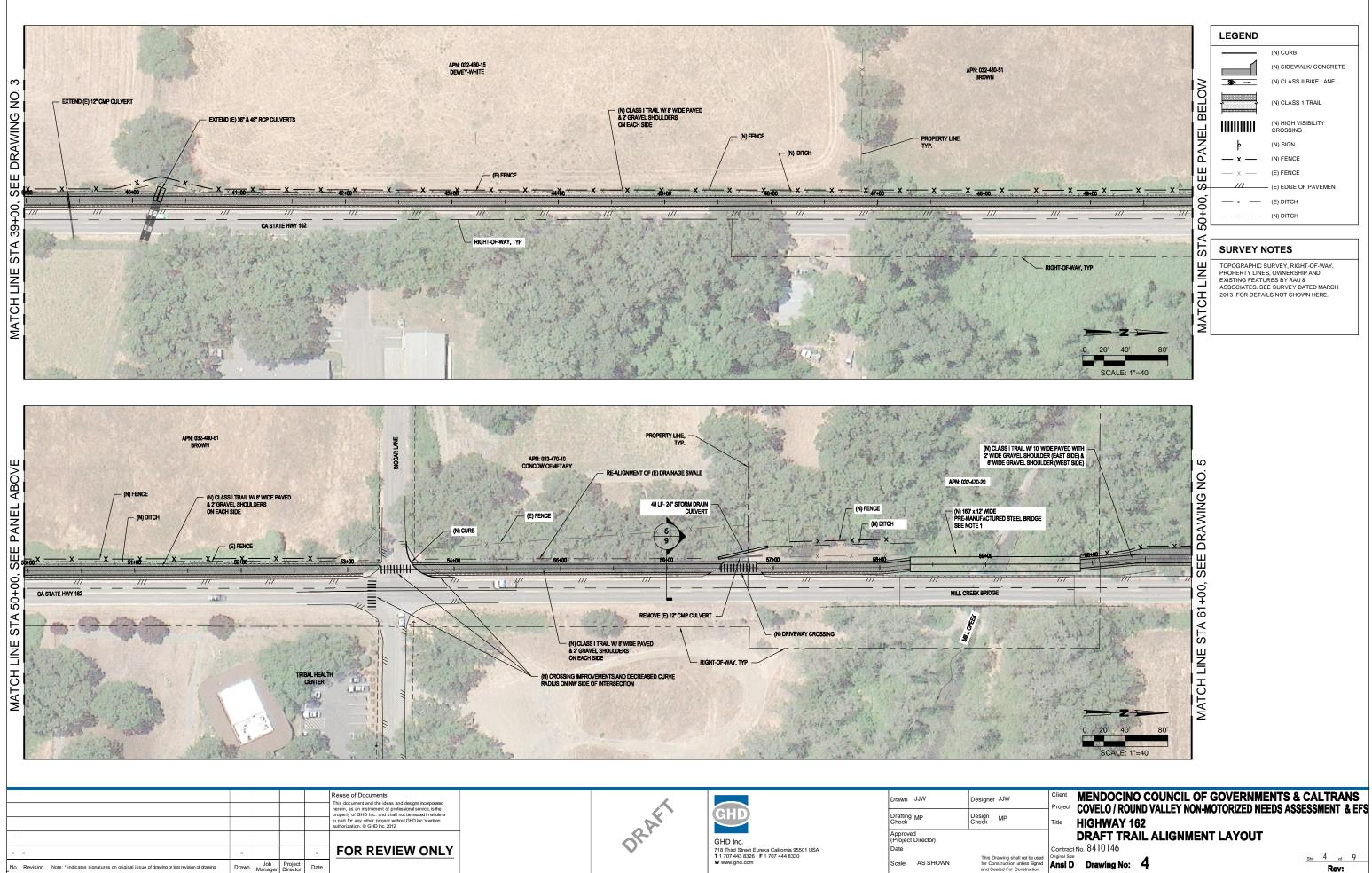
ot Date:	18 October 2013 - 5:14 PM	Plotted by: Jesse Willor	

Cad File No: G:\12435 MCOG\8410146 MCOG Covelo Round Valley EFS\06-CAD\Sheets\8410146-TRAIL-LAYOUT.dwg

LEGEND	
	(N) CURB
-1	(N) SIDEWALK/ CONCRETE
8 →	(N) CLASS II BIKE LANE
	(N) CLASS 1 TRAIL
	(N) HIGH VISIBILITY CROSSING
þ	(N) SIGN
— x —	(N) FENCE
— × —	(E) FENCE
///	(E) EDGE OF PAVEMENT
_, _	(E) DITCH
_ · · · · _	(N) DITCH

SURVEY NOTES

JW	Client MENDOCINO COUNCIL OF GOVERNMENTS & COVELO / ROUND VALLEY NON-MOTORIZED NEEDS ASSI Title HIGHWAY 162 DRAFT TRAIL ALIGNMENT LAYOUT Contract No. 8410146	
ing shan not be used	Ansi D Drawing No: 3	sht 3 of 9 Rev:

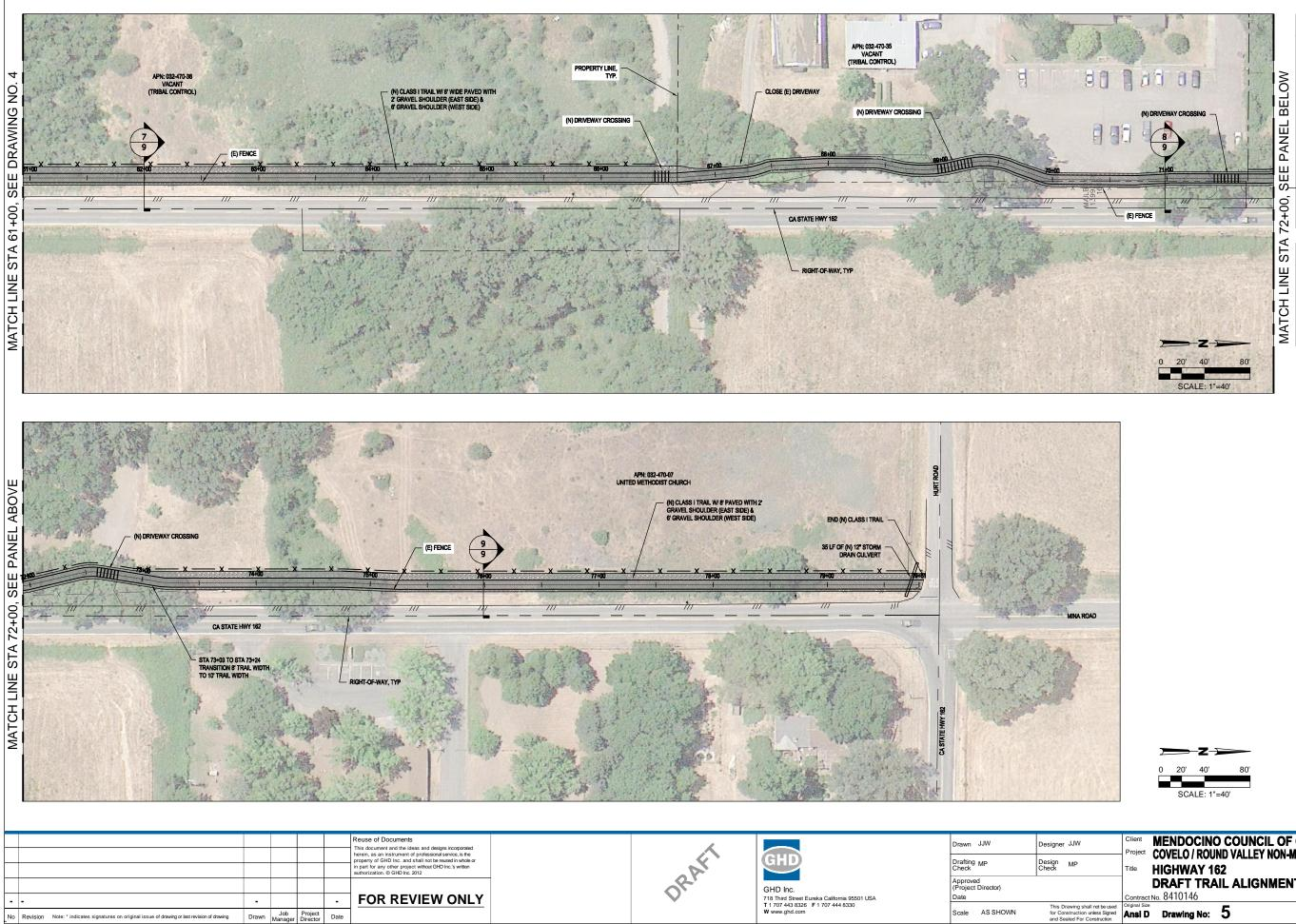


Plot Date:	18 October 2013 - 5:14 PM	Plotted by:	Jesse Willor	

Cad File No: G:\12435 MCOG

Date

\8410146 MCOG Covelo Round Valley EFS\06-CAD\Sheets\8410146-TRAIL-LAYOUT.dwg



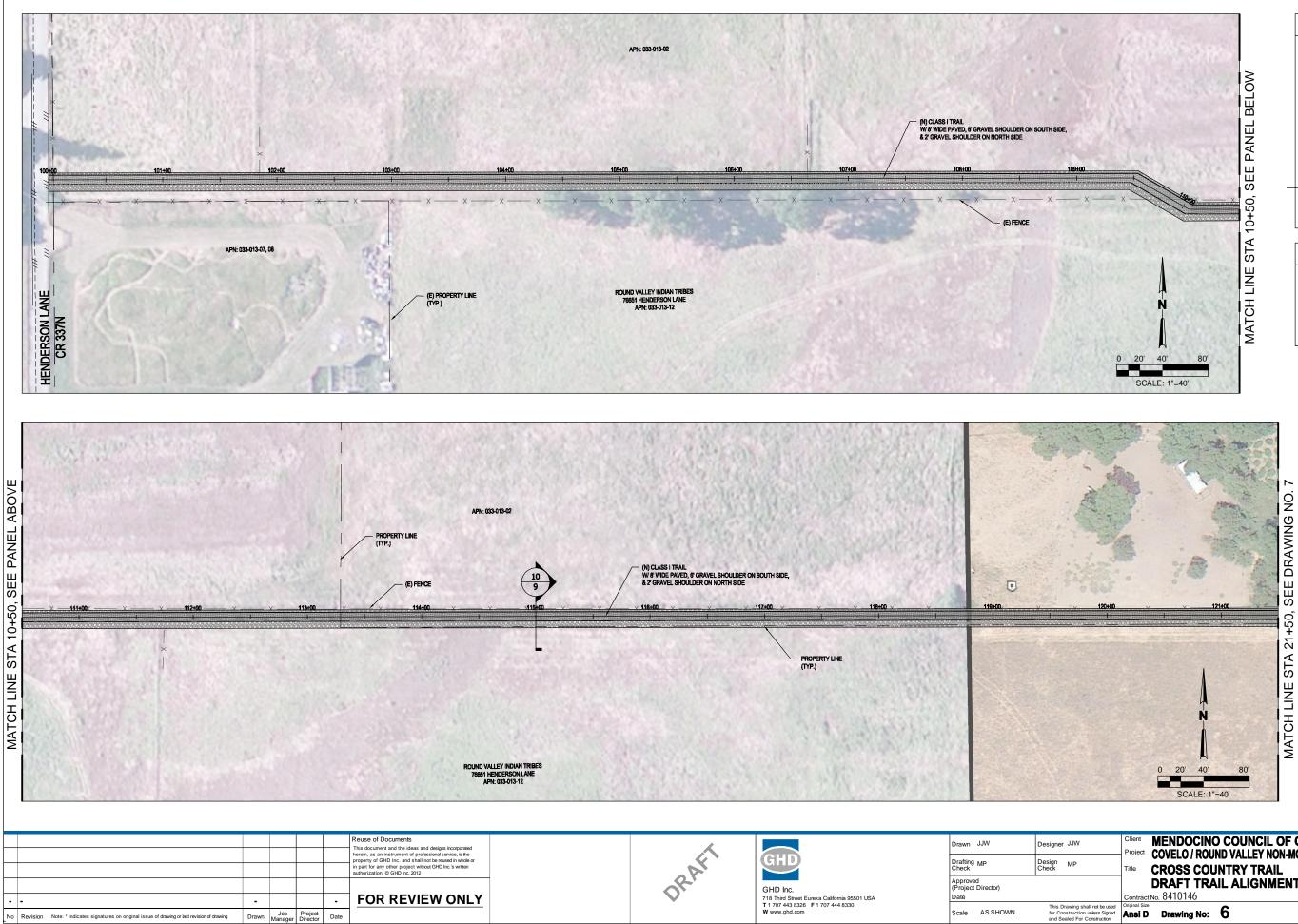
Plot Date:	18 October 2013	- 5:15 PM	Plotted by:	Jesse Willor	

Cad File No: G:\12435 MCOG\8410146 MCOG Covelo Round Valley EFS\06-CAD\Sheets\8410146-TRAIL-LAYOUT.dwg

LEGEND	
	(N) CURB
	(N) SIDEWALK/ CONCRETE
	(N) CLASS II BIKE LANE
	(N) CLASS 1 TRAIL
	(N) HIGH VISIBILITY CROSSING
þ	(N) SIGN
— x —	(N) FENCE
— × —	(E) FENCE
///	- (E) EDGE OF PAVEMENT
_, _	(E) DITCH
	(N) DITCH

SURVEY NOTES

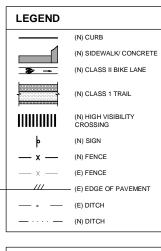
W	Client Proiect	MENDO																		
D	1.10,000	COVELO /			VA		LET	TIN		-MU	ЛО	/KIZ	460	' NEC	ED9 k	1995	.33	MEI		K ELL
F	Title	HIGHWA	Y 10	62																
]	DRAFT '	TRA	۱L.	AL	LIC	IGN	NM	IE	NT	Ľ	AY	O l	JT						
	Contract	No. 8410146	b																	
ng shall not be used	Original Size			5													Sht	5	of	9
action unless Signed For Construction	Ansi D	Drawing	No:	5														R	ev:	



Plot Date: 18 October 2013 - 5:16 PM

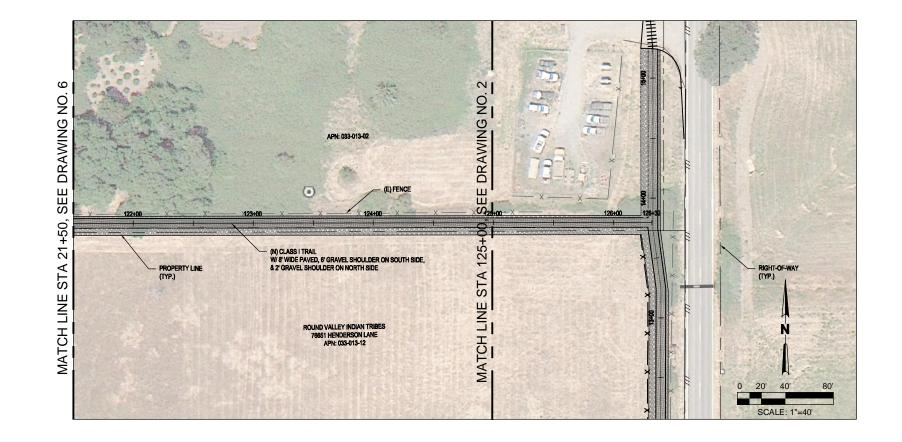
Plotted by: Jesse Willor

Cad File No: G:\12435 MCOG\8410146 MCOG Covelo Round Valley EFS\06-CAD\Sheets\8410146-TRAIL-LAYOUT.dwg

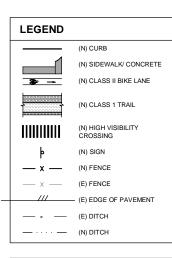


SURVEY NOTES

'		MENDOC COVELO / F											
	Title	CROSS C	OUN	ITRY	' TRA	IL							
		DRAFT 1		L AL	IGN	MEN.	T LA	YOL	JT				
	Contract I	No. 8410146											
shan not be used	Original Size			<u> </u>						Sht	6	of	9
ion unless Signed or Construction	Ansi D	Drawing I	lo: (6							R	ev:	



property of GHD Inc. and shall not be reased in whole or in part for any other project without GHD Inc.'s written authorization. 6 GHD inc. 2012 Drail	Drafting MP Check	Design MP Check	Project COVELO / ROUND VALLEY NON-MOTORIZED NEEDS ASSE	SSMENT & EFS
	Approved Project Director) Date		DRAFT TRAIL ALIGNMENT LAYOUT Contract No. 8410146	
1 1 /0/ 443 8320 F 1 /0/ 444 8330	Scale AS SHOWN	This Drawing shall not be used for Construction unless Signed and Sealed For Construction	Ansi D Drawing No: 7	_{Sht} 7 _{of} 9 Rev:



SURVEY NOTES

